FINAL NYT 10/24/06

## ORDINANCE NO. 06-29

AN ORDINANCE OF THE BOARD OF COUNTY COMMISSIONERS OF HILLSBOROUGH COUNTY, FLORIDA, AMENDING ORDINANCE NO. 04-17; EXPANDING AND CONTRACTING THE BOUNDARIES OF THE SOUTH BAY COMMUNITY DEVELOPMENT DISTRICT PURSUANT TO CHAPTER 190, FLORIDA STATUTES; PROVIDING FOR SEVERABILITY; PROVIDING AN EFFECTIVE DATE.

WHEREAS, the South Bay Community Development District (the "District"), had filed a petition with Hillsborough County requesting that the Board of County Commissioners of Hillsborough County ("County") adopt an ordinance expanding and contracting the boundaries of the District pursuant to Chapter 190, Florida Statutes; and

WHEREAS, the District was established by the County pursuant to Ordinance No. 04-17 at its regular meeting of February 24, 2004; and

WHEREAS, Petitioner designates the real property described in Exhibit "A," attached hereto, as the area of land to be added to the District; and

WHEREAS, Petitioner designates the real property described in Exhibit "B," attached hereto, as the area of land to be deleted from the District; and

WHEREAS, the District will constitute a timely, efficient, effective, responsive and economic method of delivering community development services in the area described in Exhibit "A" which the County is not able to provide at a level and quality needed to service the District,

# 539151 vi

:1

thereby providing a solution to the County's planning, management, and financing needs for the delivery of capital infrastructure therein without overburdening the County and its taxpayers; and

WHEREAS, the County has held a public hearing on the Petition in accordance with the requirements and procedures of Section 190.046(1)(b), Florida Statutes; and

WHEREAS, the County has considered the record of the public hearing and the factors set forth in Section 190.005(1)(e), Florida Statutes.

NOW THEREFORE, BE IT ORDAINED BY THE BOARD OF COUNTY COMMISSIONERS OF HILLSBOROUGH COUNTY, FLORIDA, THIS<sup>24<sup>th</sup></sup>DAY OF \_\_\_\_\_\_ October \_\_\_\_, 2006, AS FOLLOWS:

SECTION 1. FINDINGS OF FACT. The County hereby finds and states, that:

- 1. all statements contained in the Petition are provided in good faith as true and correct; and
- the Petition is not inconsistent with any applicable element or portion of the State
  Comprehensive Plan or the County's Comprehensive Plan; and
- after the expansion and contraction, the District is of sufficient size, is sufficiently compact and is sufficiently contiguous to be developable as one functional interrelated community; and
- 4. after the expansion and contraction, the District remains the best alternative available for the delivery of community development services and facilities to the land within its boundaries; and

2

# 539151 vl

- 5. after the expansion and contraction, the District's community development services and facilities remain compatible with the capacity and uses of existing local and regional community development services and facilities; and
- 6. the area served by the District after the expansion and contraction will continue to be amenable to special-district government.

## SECTION 2. CONCLUSIONS OF LAW.

- 1. This proceeding is governed by Chapter 190, Florida Statutes; and
- 2. The County has jurisdiction pursuant to Section 190.046(1)(b), Florida Statutes; and
- 3. The granting of the Petition complies with Chapter 190, Florida Statutes.

SECTION 3. AMENDMENT. The area of land described in Exhibit "A" is hereby included within the geographical boundaries of the District. The area of land described in Exhibit "B" is hereby removed from the geographical boundaries of the District. The boundaries of the expanded and contracted District will be comprised solely of the property provided for in the legal description and sketch attached as Exhibit "C," and the District shall continue to exercise the powers of Section 190.011 and 190.012, Florida Statutes.

SECTION 4. SEVERABILITY. If any section, subsection, sentence, clause, provision, or other part of this Ordinance is held invalid for any reason, the remainder of this Ordinance shall not be affected thereby, but shall remain in full force and effect.

SECTION 5. EFFECTIVE DATE. This Ordinance shall be effective immediately upon receipt of acknowledgment that a copy of this Ordinance has been filed with the Secretary of State.

3

#### # 539151 vl

## STATE OF FLORIDA

## COUNTY OF HILLSBOROUGH

I, PAT FRANK, Clerk of the Circuit Court and Ex-Officio of the Board of County Commissioners of Hillsborough County, Florida, do hereby certify that the above and foregoing is a true and correct copy of an Ordinance adopted by the Board of County Commissioners at its regular meeting of <u>Oct. 24</u>, <u>2006</u> as the same appears of record in Minute Book <u>365</u> of the Public Records of Hillsborough County, Florida.

)

WITNESS my hand and official scal this  $30^{4h}$  day of October ..., 20.06

PAT FRANK, CLERK FLORIDA By: Deputy Cleri

Approved as to form and legal sufficiency:

ttomev

COUNTY ATTORNEY

Assistant Court

By:

# 539151 vl

## EXHIBIT "A"

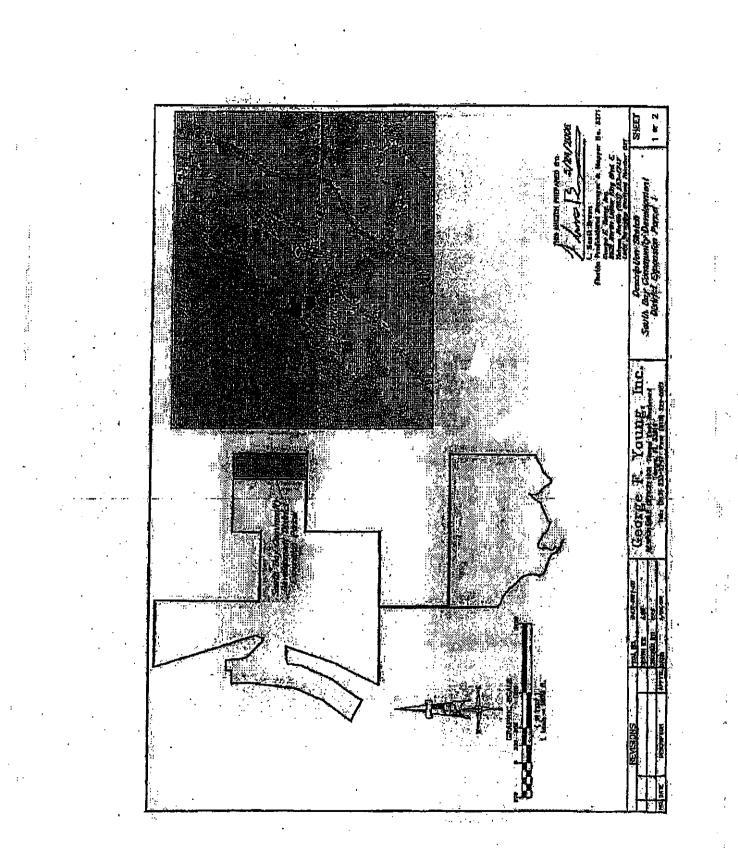
# LEGAL DESCRIPTION OF AREA TO BE ADDED TO THE DISTRICT


· · ·


LEGAL DESCRIPTION: (South Bay Community Development District Expansion Parcel 1, Official Records Book 9007, Page 1750)

A Parcel of land in the Southwest 1/4 of the Northwest 1/4 of Section 1, Township 32 South, Range 18 East, Hillsborough County, Florida, explicitly described as Follows:

From the Southwest corner of said Section 1, proceed thence on the West boundary thereof, North 00 degrees, 20 minutes, 02 Seconds West, a distance of 2652.45 fact to the Southwest corner of the Southwest 1/4 of the Northwest 1/4 of said Section 1, thence on the South boundary thereof, South 89 degrees, 36 minutes, 09 seconds East, a distance of 914.03 fact to the Point of Beginning. From the Point of Beginning thus described, proceed thence North 00 degrees, 02 minutes, 48 seconds East, a distance 1525.45 fact to a point on the North Boundary of the Southwest 1/4 of the Northwest 1/4 of said Section 1; proceed thence on the North boundary thereof, South 89 degrees, 34 minutes, 51 seconds East, a distance of 427.27 fact to the Northwest corner of said Southwest 1/4 of the Northwest 1/4 of Section 1; thence on the East boundary thereof, South 00 degrees, 02 minutes, 49 seconds West, a distance of 1325.29 feet to the Southeast corner of said Southwest 1/4 of the Northwest 1/4 of Section 1; thence on the Southeast corner of said Southwest 1/4 of the Northwest 1/4 of Section 1; thence on the Southeast corner of said Southwest 1/4 of the Northwest 1/4 of Section 1; thence on the Southeast corner of said Southwest 1/4 of the Northwest 1/4 of Section 1; thence on the Southeast corner of said Southwest 1/4 of the Northwest 1/4 of Section 1; thence on the South boundary thereof, North 89 degrees, 36 minutes, 09 seconds West, a distance of 427.26 feet to the Point of Beginning.







÷:

DESCRIPTION (South Bay Community Development Distilier Expansion Parcel 2, Official Records Back 14154, Page 1081 of the Public Resords of Ellishandigh County, Floriday.

. . .

υĝ


, 17. - <sup>1</sup>

A period of lend wide to the Southerst 1/4 of Section 2, Township 12, South Range 18 Best, Fullsbornugh County, Florida, more particularly described as follows:

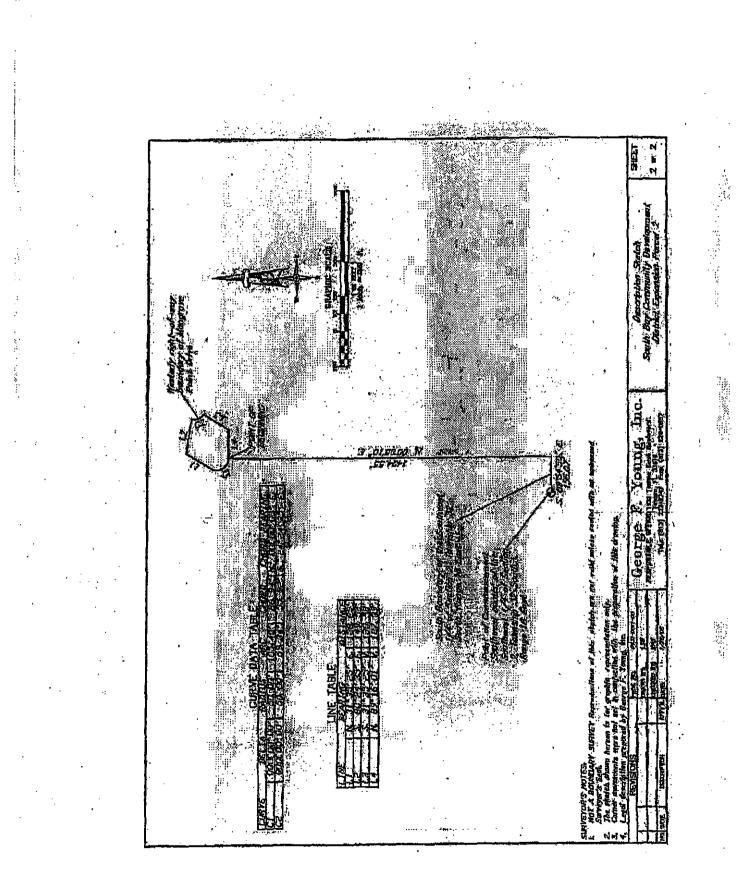
Commercine of the first typest entries of the Syntheset L/A of soils Synthese 2. Sector of the first typest entries of the Syntheset L/A of soils Synthese 3. Sector of List typest of the Sport Longardery, of said Southeast 1/4 of Sector 3. List of them topics in Correct left at a distance of List 1/4 of Sector 3. List of them topics in Correct left at a distance of List 1/4 of Sector 3. List of them topics in Correct left at a distance of List 1/4 of Sector 3. List of them topics in Correct left at a distance of List 1/4 of Sector 3. List of the State of the Sport List at a distance of List 1/4 of Sector 3. List of the State of the Sport List of the Sector 3. List of List 1/4 of Sector 3. List of the State of the Sector 3. Sector 3. Sector 3. Sector 3. Sector 3. List distance of List 2. Sector 3. Sector 3. List distance of List 2. List distance of List 2. List distance of List 2. List distance 3. Lis

۰, بد

. 😗



. .



.


.

.

LEGAL DESCRIPTION; (South Bay Community Development District Expansion Parcel 3, Deed Book 1977, Page 11

i

The east 100.00 feet of the South 40 acres of Government Lot 2 of Section 2, Township 32 South, Range 18, East, Hillsborough County, Florida as described In Warranty Deed to Hillsborough County, Florida, in Deed Book 1977, Page 11



• •

w. som als w

÷

÷.,

220 err

.

A CONTRACT OF A CONTRACT OF


# EXHIBIT "B" LEGAL DESCRIPTION OF AREA TO BE DELETED FROM THE DISTRICT

# DESCRIPTION (ELAPP Exchange Parcel)

That part of the Southeast 1/4 of the Southeast 1/4 of Santien 2, Township 32 South Range 12 East lying roothing of Shall Point Road, ANJ Storphy of the Southwest 1/4 of the Southwest 1/4, of Section 1, Township 32 South Bange 18 Days lying Northerly of Shall Point Road, being more particularly described as follows:

CANEL IN MARK


The story's setch his period contains 74,448 abres more or lens of 7282000 suppore feet more w less



. . . . . . . . . . . . .

and a second second

-----



## EXHIBIT "C"

# LEGAL DESCRIPTION OF DISTRICT AFTER EXPANSION AND CONTRACTION

· · · · · · · ·

## DESCRIPTION (South Bay Community Development District)

A portion of Sections 1, 2, 11, and 12, Township 32 South, Range 18 East, Hillsborough County, Florida, being more particularly described as follows:

Commence at the Northwest corner of said Section 1; thence on the West boundary of said Section 1, South 00°22'44" East, a distance of 1326.18 feet to the POINT OF BEGINNING; thence on the North boundary of the Southwest 1/4 of the Northwest 1/4 of said Section 1, South 89°36'27" East, a distance of 1350.10 feet; thence on the East boundary of the Southwest 1/4 of the Northwest 1/4 of said Section 1, South 00°00'38" West, a distance of 1325.35 feet; thence on the South boundary of the Southwest 1/4 of the Northwest 1/4 of said Section 1, North 89°38'12" West, a distance of 1341.37 feet: thence on the West boundary of said Section 1, South 00°21'40" Bast, a distance of 1325.98 feet; thence on the North boundary of the Southeast 1/4 of the Southeast 1/4 of said Section 2, South 89°46'32" West, a distance of 1291.02 feet to a point being 30.00 feet East of the West boundary of the Southeast 1/4 of the Southeast 1/4 of said Section 2; thence parallel with and 30.00 feet East of said West boundary, South 00°25'36" East, a distance of 1230.75 feet; thence the following three (3) courses on a line being 30,00 feet Northerly of and parallel with the Northerly right-of-way line of Shell Point Road: (1) South 58°06'40" East, a distance of 6.95 feet; (2) South 89°54'46" East, a distance of 1284.01 feet; (3) South 89°54'29" East, a distance of 1323.81 feet to a point on the East boundary of the Southwest 1/4 of the Southwest 1/4 of said Section 1: thence on said East boundary, South 00°20'49" East, a distance of 85,00 feet; thence on the East boundary of Government Lot 4 of said Section 12, South 01°38'11" West, a distance of 55.02 feet to a point on the Southerly right-of-way line of Shell Point Road; thence continue on said East boundary, South 00°5739" West, a distance of 1366.30 feet more or less to the Mean High Water Line of The Little Manatce River, thence meandering said Mean High Water Line the following seventy (70) courses: (1) South 63°07'50" West, a distance of 37.93 feet; (2) South 72°30'19" West, a distance of 55.22 feet; (3) South 50°19'00" West, a distance of 27.20 feet; (4) South 47°42'52" West, a distance of 54.25 feet; (5) South 67°47'10" West, a distance of 34.44 feet; (6) South 72°28'24" West, a distance of 42.94 feet; (7) South 63°44'06" West, a distance of 77.74 feet; (8) South 47°50'24" West, a distance of 45.25 feet; (9) South 41°34'37" West, a distance of 55.49 feet; (10) South 41°31'09" West, a distance of 26.40 feet; (11) South 39°35'34" West, a distance of 54.50 feet; (12) South 64°19'48" West, a distance of 23.52 feet; (13) North 58°26'18" West, a distance of 46.43 feet; (14) North 33°08'20" West, a distance of 123.27 feet; (15) North 47°35'18" West, a distance of 77.77 feet; (16) North 47°03'30" West, a distance of 60.27 feet; (17) North 31°40'52" West, a distance of 60.72 feet; (18) North 03°23'38" East, a distance of 94.86 feet; (18) North 30°46'38" East, a distance of 20.04 feet; (19) South 47°00'59" West, a distance of 120.73 feet; (20) South 28°02'35" West, a distance of 38.38 feet; (21) South 33°27'14" West, a distance of 90.79 feet; (22) South 68°35'50" West, a distance of 153.38 feet; (23) South 65°33'16" West, a distance of 143.15 feet; (24) South 84°50'10" West, a distance of 31.78 feet; (25) South 37°21'41" West, a distance of 42.68 feet; (26) South 53°14'24" West, a distance of 18.40 feet; (27) North.72°02'06" West, a distance of 140,29 feet; (28) North 50°42'33" West, a distance of 66,45 feet; (29) North 16°06'37" West, a distance of 32.31 feet; (30) North 66°49'41" West, a distance of 82.24 feet; (31) North 53°29'28" West, a distance of 41.85 feet; (32) North 64°38'41" West, a distance of 110.76 feet; (33) South 36°08'16" West, a distance of 50.67 feet; (34) South 35°29'13" West, a distance of 24.83 feet; (35) South 00°43'45" West, a distance of 42.18 feet; (36) South 14°34'16" Bast, a distance of 38.12 feet; (37) South 12°29'55" West, a distance of 65.59 feet; (38) South 26°14'28" West, a distance of 41.03

feet; (39) South 02°42'44" East, a distance of 37.45 feet; (40) South 53°35'52" East, a distance of 70.69 feet; (41) South 34°29'58" West, a distance of 21.94 feet; (42) South 55°16'26" West, a distance of 21,45 feet; (43) South 27°19'18" East, a distance of 67.29 feet; (44) South 75°04'22" East, a distance of 57.10 feet; (45) South 69°46'22" East, a distance of 49.08 feet; (46) South 43°08'14" East, a distance of 32.86 feet: (47) North 71°30'41" West, a distance of 55.97 feet: (48) North 72°02'37" West, a distance of 56.24 feet; (49) North 62°40'23" West, a distance of 76.72 feet; (50) North 39°54'33" West, a distance of 83.83 feet; (51) North 23°52'02" West, a distance of 46.34 feet; (52) North 29°52'21" West, a distance of 44.33 feet; (53) North 59°50'47" West, a distance of 105.93 feet; (54) North 74°51'08" West, a distance of 90.54 feet; (55) North 67°11'07" West, a distance of 99.80 feet; (56) North 58°57'40" West, a distance of 74.65 feet; (57) North 25°36'06" West, a distance of 64.50 feet; (58) North 34°59'58" Bast, a distance of 36.22 feet; (59) North 07°01'28" Bast, a distance of 82.64 feet: (60) North 02°35'57" West, a distance of 46.23 feet: (61) North 19°30'58" West, a distance of 96.26 feet; (62) North 29°56'23" West, a distance of 78.13 feet; (63) North 50°33'08" West, a distance of 115.55 feet; (64) North 35°54'21" West, a distance of 124,16 feet; (65) North 45°29'59" West, a distance of 100.11 feet; (66) North 37°19'22" West, a distance of 58.11 feet; (67) North 65°50'06" West, a distance of 93.48 feet; (68) North 69°21'33" West, a distance of 87.57 feet; (69) North 43°32'38" West, a distance of 65.27 feet; (70) North 15°23'00" West, a distance of 38,23 feet to a point on the West boundary of Government Lot 1 of said Section 11: thence on said West boundary, North 00°26'31" West, a distance of 659.44 feet to a point on the Southerly right-of-way line of Shell Point Road; thence continue on said West boundary, North 00°26'31" West, a distance of 85.42 feet; thence on the South boundary of the East 100,00 feet of the South 40 acres of Government Lot 2 of Section 2, Township 32 South, Range 18 East, Hillsborough County, Florida as described in Warranty Deed to Hillsborough County, Florida in Deed Book 1977, Page 11 of the Public Records of Hillsborough County, Florida, North 89°54'46" West, a distance of 100,00 feet; thence on the West boundary of said East 100,00 feet, North 00°25'36" West, a distance of 1320.00 feet to a point on the North boundary of said South 40 acres; thence on said North boundary, North 89°54'26" West, a distance of 1215.38 feet to a point on the Corrected Hillsborough County Bulkhead Line as per the map or plat thereof recorded in Plat Book 39, Page 89 of the Public Records of Hillsborough County, Florida; thence the following twelve (12) courses on said Bulkhead Line; (1) North 25°51'18" East, a distance of 822.83 feet; (2) North 18°30'24" East, a distance of 959.04 feet; (3) South 89°08'29" West, a distance of 259.25 feet to a point of curvature; (4) Southwesterly 71.14 feet along the arc of a curve to the left, said curve being concave Southeasterly, having a radius of 50,00 feet, a central angle of 81°30'55", and a chord bearing and distance of South 48°23'02" West, 65.29 feet to a point of tangency; (5) South 07°37'34" West, a distance of 228.28 feet; (6) South 22°54'54" West, a distance of 612.63 feet; (7) South 33°52'34" West, a distance of 635.93 feet; (8) North 62°40'46" West, a distance of 402.63 fect; (9) North 33°52'34" Bast, a distance of 643,52 feet; (10) North 22°54'54" Bast, a distance of 513.85 feet; (11) North 06°12'27" Bast, a distance of 815.14 feet; (12) North 01°53'16" West, a distance of 344.92 feet to a point on the Southerly boundary of Bahia Del Sol Condominium as recorded in Official Records Book 3831, Page 753 of the Public Records of Hillsborough County, Florida; thence on said Southerly boundary, North 88°01'21" East, a distance of 228.67 feet to a point on the Westerly right-of-way line of Bahia Beach Drive as shown on Bahia Beach South Unit as per the map or plat thereof recorded in Plat Book 40, Page 81 of the Public Records of Hillsborough County, Florida; thence on said Westerly right-of-way line, North 01°58'57" West, a distance of 89.52 feet; thence departing said Westerly right-of-way line, North 88°01'03" East, a distance of 55.00 feet; thence on the Southerly boundary of Bahia Del Sol II Condominium as

recorded in Official Records Book 3918, Page 1386 of the Public Records of Hillsborough County. Florida, North 86°33'34" East, a distance of 124.70 feet to a point on said Corrected Hillsborough County Bulkhead Line; thence the following seven (7) courses on said Bulkhead Line; (1) South 04°52'56" Bast, a distance of 298.45 feet to a point of curvature; (2) Southeasterly 109.18 feet along the arc of a curve to the left, said curve being concave Northeasterly, having a radius of 154.00 feet, a central angle of 40°37'15", and a chord bearing and distance of South 25°11'33" Bast, 106.91 feet to a point of tangency; (3) South 45°30'11" East, a distance of 356.31 feet to a point of curvature; (4) Southeasterly 70.49 feet along the arc of a curve to the left, said curve being concave Northeasterly, having a radius of 92,00 feet, a central angle of 43°54'10", and a chord bearing and distance of South 67°27'16" Bast, 68.78 feet to the end of said curve; (5) North 18°30'23" Bast, B distance of 141.04 feet; (6) North 17°18'46" West, a distance of 1797.77 feet; (7) North 09°54'16" West, a distance of 81.18 feet to a point on the North boundary of said Section 2; thence on said North boundary, South 89°34'01" East, a distance of 1143.96 feet: thence departing said North boundary, South 00°25'59" West, a distance of 1840.11 feet; thence South 89°34'00" East, a distance of 1193.82 feet to a point on the East boundary of said Section 2: thence on said East boundary, North 00°21'59" West, a distance of \$13.91 feet to the POINT OF BEGINNING.

#### LESS AND EXCEPT:


Description (taken from Official Records Book 9007, Page 1750 of the Public Records of Hillsborough County, Florida):

### (Lift Station)

A parcel of land lying in Section 2, Township 32 South, Range 18 East, Hillsborough County, Florida, explicitly described as follows:

From the Southeast corner of said Section 2, proceed thence on the South boundary thereof, also being the centerline of Shell Point Road, (Bellamy Avenue), at this point, N 89°54'50" W, a distance of 1694.30 feet thence N 00°05'10" E, a distance of 3009.28 feet to the Point of Beginning; thence N 88°38'50" W, a distance of 35.00 feet; thence N 01°21'10" B, a distance of 42.00 feet; thence S 88°38'50" E, a distance of 35.00 feet; thence S 01°21'10" W, a distance of 42.00 feet to the Point of Beginning.

The above described parcel contains at total of 309.349 acres more or less, or 13,475,255 square feet more or less.



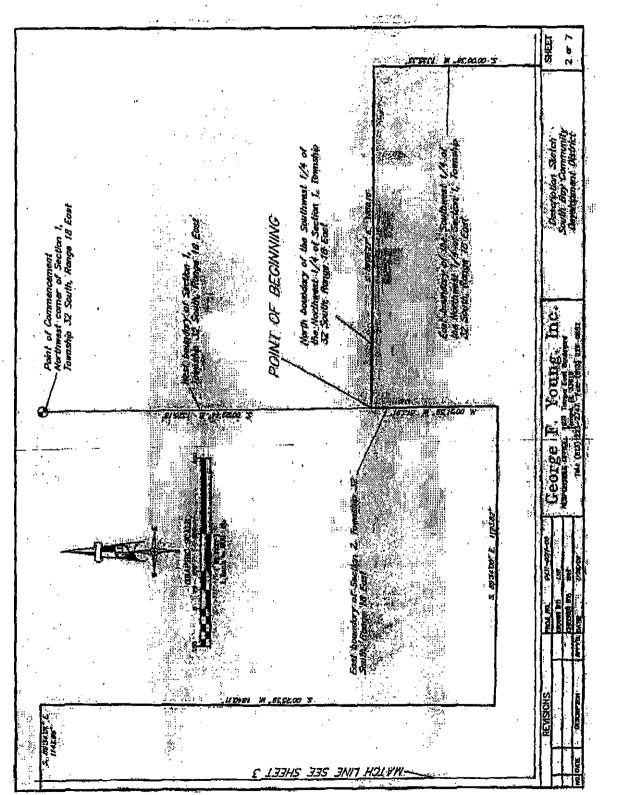
Press, and a submer

:

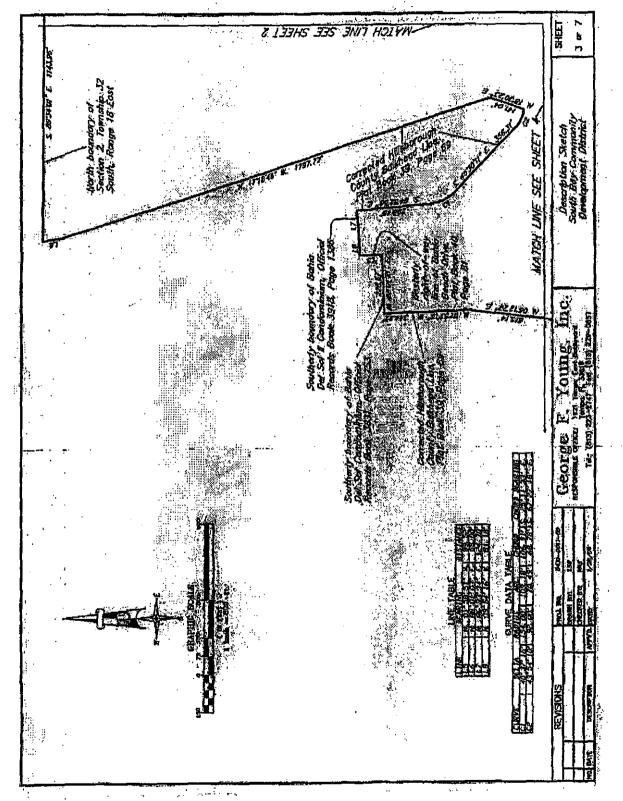
.....

Server -----

٩



:

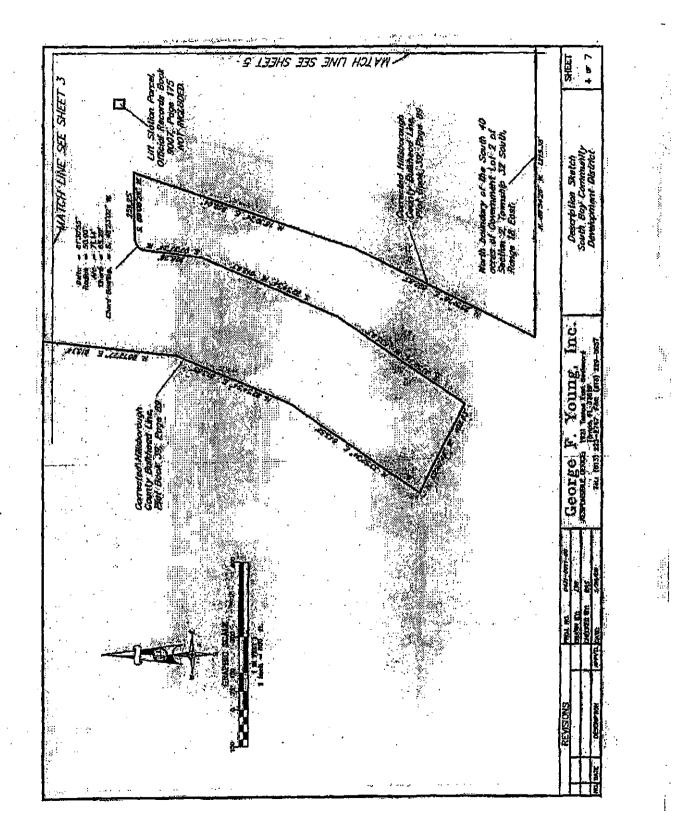


Superior States

... ,.

.

1

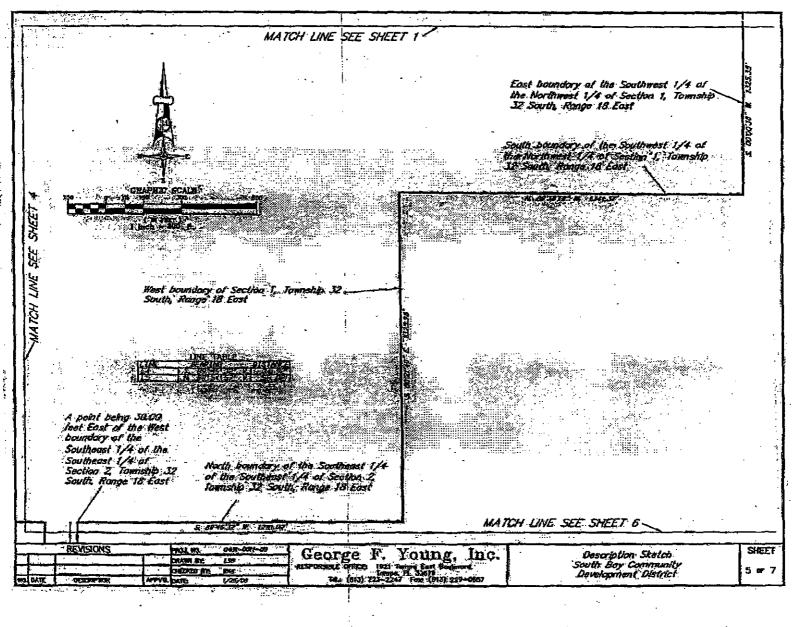



A DESCRIPTION OF A DESCRIPTION OF

ç,

.


. . .





.

. . .



.

ł,

 $\sim r^{2}$ 

₽, 



## STATE OF FLORIDA DEPARTMENT OF STATE STATE LIBRARY AND ARCHIVES OF FLORIDA

JEB BUSH Governor SUE M. COBB Secretary of State

October 31, 2006

Gail M. Letzring, Manager-BOCC Records Clerk of the Circuit Court Hillsborough County P.O. Box 1110, 12<sup>th</sup> Floor Tampa, Florida 33601


Dear Ms. Letzring:

Pursuant to the provisions of Section 125.66, Florida Statutes, this will acknowledge receipt of your letters dated October 30, 2006 and certified copies of Hillsborough County Ordinance Nos. 06-29 and 06-30, which were filed in this office on October 31, 2006.

Sincerely,

Liz Cloud Program Administrator

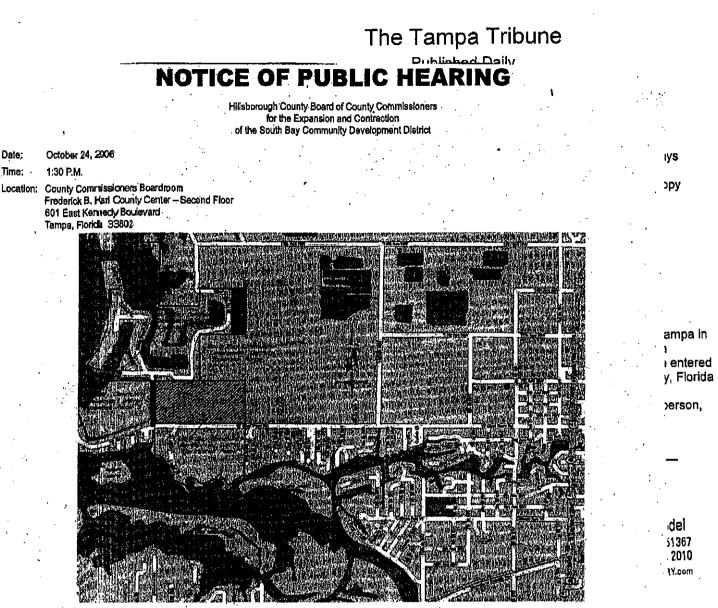
LC/bpn



DIRECTOR'S OFFICE R.A. Gray Building • 500 South Bronough Street • Tallahossee, Florida 32399-0250 850.245.6600 • FAX: 850.245.6735 • TDD: 850.922.4085 • http://dlis.dos.state.fl.us

COMMUNITY DEVELOPMENT 850.245.6600 + FAX: 850.245.6643 STATE LIBRARY OF FLORIDA 850.245.6600 • FAX: 850.245.6744 STATE ARCHIVES OF FLORIDA 850.245.6700 • FAX: 850.488.4894

LEGISLATIVE LIBRARY SERVICE 850.488.2812 • FAX: 850.488.9879 RECORDS MANAGEMENT SERVICES 850.245.6750 • FAX: 850.245.6795 ADMINISTRATIVE CODE AND WEEKLY 850.245.6270 • FAX: 850.245.6282



In compliance with the provisions of Chapter 190, Floride Statutes, a public hearing will be held by the Hillsborough County Board of County Commissioners beginning at 1:30 p.m. on October 24, 2006, in the Boardroom in the Frederick B. Karl County Center, Second Floor, 601 East Kennedy Boulevard, Tampa, Florida 33602; to consider a petition and the adoption of an ordinance to expand and contract the boundaries of the South Bay Community Development District.

The title of the proposed ordinarice is as follows:

AN ORDINANCE OF THE BOARD OF COUNTY COMMISSIONERS OF HILLSBOROUGH COUNTY, FLORIDA, AMENDING ORDINANCE NO. 04-17; EXPANDING AND CONTRACTING THE BOUNDARIES OF THE SOUTH BAY COMMUNITY DEVELOPMENT DISTRICT PURSUANT TO CHAPTER 190, FLORIDA STATUTES; PROVIDING FOR SEVERABILITY; PROVIDING AN EFFECTIVE DATE.

The Community Development District is located in southwestern Hillsborough County, west of the intersection of United States Highway 41 and State Road 674 near Ruskin, bounded by Tampa Bay on the west and the Little Manatee River on the south and contains 367,006 acres more or less. The Petitioner has proposed to expand and contract the Community Development District to plan, finance, acquire, construct, operate, and maintain all infrastructure and community facilities which may be authorized for such districts under Fiorda law, including but not limited to water management, water supply, sewer, wastewater management, bridges or culverts, roads and street lights, parks and recreational facilities, security facilities, mosquito control and certain other projects when expressly approved or required by a local government and any other facilities in accordance with Section 190.012, Fiorda Statutes.

Copies of the petition, the proposed ordinance, and department reports are open to the public inspection at the Clerk of the Board of County Commissioners of Hillsborough County, 601 East Kennedy Boulevard, 12th Floor, Tampa, Florida 33602.

All Interested persons and affected units of general-purpose local government shall be given an opportunity to appear at the hearing and present oral or written comments on the petitions. Any persons or affected unit of general-purpose local government who wishes to appeal any decisions made by the Board with respect to any matter considered at this public hearing will need a record of the proceedings, and, for that purpose, the person or unit of general local government may need to insure that a verbatim recerd of the proceedings is made that includes the testimony and evidence upon which the appeal is to be based.

In accordance with the Armericans with Disabilities Act and Section 286.26, Florida Statutes, persons with disabilities needing special accommodation to participate in this meeting should contact the Hillsborough County Community Relations Section of the Communications Department, (813) 272-5275, at least forty-eight (48) hours prior to the date of the meeting.

October 13, 2006

Order # 0001,892017

5306 '

## 1169181 -- GRAYROBINSN, P.A.

000000 10, 2000



October 30, 2006

MS LIZ CLOUD CHIEF BUREAU OF ADMINISTRATIVE CODE DEPARTMENT OF STATE 500 SOUTH BRONOUGH ST RA GRAY BLDG RM 101 TALLAHASSEE FL 32399-0250

Re: Ordinance # 06-29 Amending Ordinance 04-17 South Bay Community Development District -Expansion and Contraction of Boundaries

Dear Ms. Cloud:

Pursuant to the filing requirements of Florida Statutes 125.66, we are forwarding (by Federal Express) an executed original of Hillsborough County Ordinance #06-29, adopted by the Board of County Commissioners on October 24, 2006. It is respectfully requested that you provide this office with the required official acknowledgment of your receipt and filing of said ordinance.

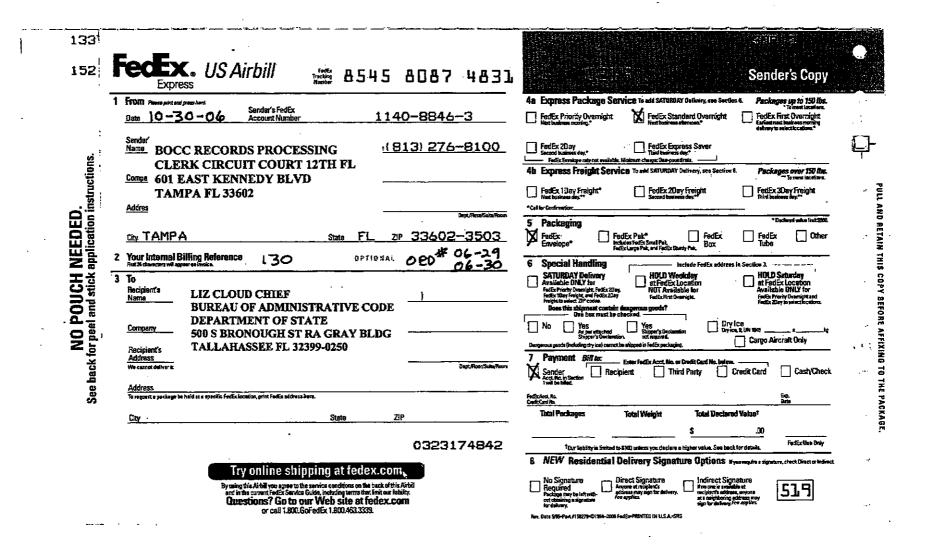
Sincerely,

Bv Gail M. Letzring.

Manager, BOCC Records

bam Attachment Federal Express AB# 8545 8087 4831

. . . . . .



## FLORIDA COUNTY ORDINANCE DATA RETRIEVAL SYSTEM (CODRS) CODING FORM

Instructions: Florida's Department of State, Bureau of Administrative Code has developed the County Ordinance Data Retrieval System (CODRS) to facilitate the tracking of County ordinances in Florida's 67 Counties. CODRS' data base is composed of over 25,000 county ordinances enacted since 1974.

We request your cooperation in completing this coding form. It is to be completed whenever your county enacts a new ordinance. Simply complete this form and include it with other pertinent ordinance information that is submitted to the Bureau of Administrative Code.

To code this form properly, please refer to the "keyfields" description sheet that has been given to your County Attorney's Office. If you do not have this sheet please contact the Bureau. We will be happy to fax one to you for referencing purposes. Please fill out this form as completely as is possible.

Thank you for your assistance. Should you need further assistance please contact the Bureau of Administrative Code, Department of State at (850)245-6270 or Suncom 205-6270.

COUNTY: Hillsborough COUNTY ORDINANCE # 06 - 29
PRIMARY KEYFIELD DESCRIPTOR: Special Districts
SECONDARY KEYFIELD DESCRIPTOR: Governments/Agencies
OTHER KEYFIELD DESCRIPTOR: Expansion/Contraction Boundaries
ORDINANCE DESCRIPTION: South Bay CDD (25 characters maximum including spaces)
ORDINANCES AMENDED: (List below the ordinances that are amended by this legislation. If more than two, list the most recent two.)
AMENDMENT # 1; () AMENDMENT # 2: ()
ORDINANCES REPEALED: (List below the ordinances that are repealed by this legislation.)
REPEAL # 1: () REPEAL # 3: ()
REPEAL # 2: () REPEAL # 4: ()
(Others repealed: List all that apply):
FOR OFFICE USE ONLY): COUNTY CODE NUMBER: ()
KEYFIELD 1 CODE: () KEYFIELD 2 CODE: ()
KEYFIELD 3 CODE: () Rev. 4/10/01

# Office of the County Attorney

BOARD OF COUNTY COMMISSIONERS Brian Blair Kathy Crator Ken Hagan Jim Norman Thomas Scott Mark Sharpe Ronda Storms



## **MEMORANDUM**

To: Beverly Miller, BOCC Records

From: Nancy Y. Takemori, Assistant County Attorney

**Re:** Expansion and Contraction of South Bay Community Development District

Date: October 30, 2006

An original final copy of the above-referenced ordinance adopted by the BOCC on October 24, 2006 is attached. Please number and certify the ordinance and file with the Florida Department of State in accordance with Section 125.66, Florida Statutes.

Please provide this office with a date-stamped copy of the official acknowledgement from the Department of State that the ordinance has been filed, showing receipt by your office. Also, I have attached the proof of notice in the Tampa Tribune.

Thank you for your assistance with this matter.

NYT:pww

Attachments

10/30/2006

Memo to BOCC clerk with South Bay CDD ordinance.doc

601 E. Kennedy Boulevard, 27th Floor Post Office Box 1110 · Tampa, Florida 33601 (813) 272-5670 Fax: (813) 272-5231 An Affinnative Action/Equal Opportunity Employer Renée Francis Lee, County Attorney Donald R. Odom, Deputy County Attorney

#### Managing Attomess

Christine M. Beck Robert E. Brazel Hank Ennis Mary Helen Farris Suan J. Fernandez Sheree C. Fish Adam J. Gormly Jennie Granahan Tarr